THE KENYA NATIONAL EXAMINATIONS COUNCIL Kenya Certificate of Secondary Education

312/2

Paper 2

GEOGRAPHY

Mar. 2022 - 23/4 hours



Name	Index Number
Candidate's Signature	Date

Instructions to candidates

- (a) Write your name and index number in the spaces provided above.
- (b) Sign and write the date of examination in the spaces provided above.
- (c) This paper consists of two sections; A and B.
- (d) Answer all the questions in section A.
- (e) Answer question 6 and any other two questions from section B.
- (f) Answers must be written in the spaces provided at the end of question 10.
- (g) This paper consists of 20 printed pages.
- (h) Candidates should check the question paper to ascertain that all the pages are printed as indicated and that no questions are missing.
- (i) Candidates should answer the questions in English.

For Examiner's Use Only

Section	Questions	Maximum Score	Candidate's Score
A	1-5	25	
	6	25	
В		25	
		25	
	Total Score	100	





SECTION A

Answer all the questions in this section.

1. (a) State two climatic conditions favouring coffee growing in the Kenya highlands.

(2 marks)

(b) Give three problems facing coffee farming in Kenya.

(3 marks)

2. (a) What is land reclamation?

(2 marks)

(b) State three physical factors that influenced the location of Perkerra Irrigation Scheme.

(3 marks)

5 (a) Differentiate between game reserves and national parks.

(2 marks)

(b) Give three ways in which tourism is significant to Switzerland.

(3 marks)

4. (a) Apart from railway transport, name two other means of transport.

(2 marks)

(b) Outline three advantages of railway transport.

(3 marks)

5. (a) Identify two types of internal trade.

(2 marks)

(b) State three economic benefits of the European Union to member countries.


(3 marks)



SECTION B

Answer question 6 and any other two questions from this section.

6. Study the photograph provided and answer question 6(a).



- (a) (i) Identify the type of photograph shown above. (1 mark)
 - (ii) What time of the day was the above photograph taken? (1 mark)
 - (iii) Draw a rectangle measuring 15 cm by 10 cm. On it, sketch and label the features shown on the photograph. (6 marks)
- (b) (i) List **three** rivers in Kenya which cause large scale flooding. (3 marks)
 - (ii) Explain **four** effects of flooding in Kenya. (8 marks)
- (c) Explain **three** ways through which floods can be controlled in Kenya. (6 marks)



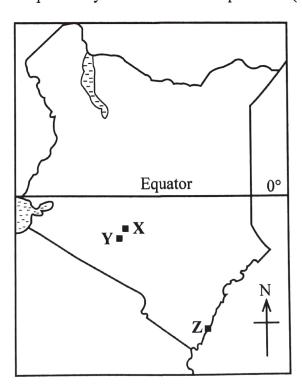
A172

101



- 7. (a) (i) (2 marks) Name **two** main horticultural crops that are grown in Kenya.
 - (ii) Why is horticultural produce mainly exported by air? (3 marks)
 - (b) Give four reasons why flowers are mostly grown in greenhouses in Kenya. (4 marks)
 - (c) Explain the contribution of horticulture to the economy of Kenya. (8 marks)
 - (d) Explain the differences between horticulture farming in Kenya and Netherlands. (8 marks)
- 8. Define the term energy. (2 marks) (a)
 - (b) (i) Apart from water, list three other renewable sources of energy which are exploited in Kenya. (3 marks)
 - Explain four physical factors that favoured the development of the Seven Forks (ii) hydro-electric power projects. (8 marks)
 - (4 marks) (c) Give four disadvantages of using coal as a source of energy.
 - (d) Explain four effects of energy crisis in Kenya. (8 marks)
- Apart from motor-vehicle assembly, name three other non-agricultural 9. (i) (a) (3 marks) manufacturing industries in Kenya.

Use the map of Kenya below to answer question 9(a)(ii).







- (ii) Name towns marked **X**, **Y** and **Z** where motor-vehicles are assembled. (3 marks)
- Explain how each of the following factors influence location of industries: (b)
 - Transport and communication (i)

(4 marks)

(ii) Labour. (4 marks)

- State three reasons why the government of Kenya encourages establishment of (c) (3 marks) industries in the rural areas.
- Explain four challenges of industrialisation in Kenya. (d)

(8 marks)

- State three reasons why it is necessary for a country to carry out population census. 10. (a) (3 marks)
 - Explain economic factors that influence population distribution in East Africa. (6 marks) (b)
 - Outline four measures that have been taken by the government of Kenya to (c) (i) (4 marks) reduce the infant mortality rate.
 - (ii) State four effects of a high ageing population in a country.

(4 marks)

Explain four causes of urban-rural migration in Kenya. (d)

(8 marks)



101

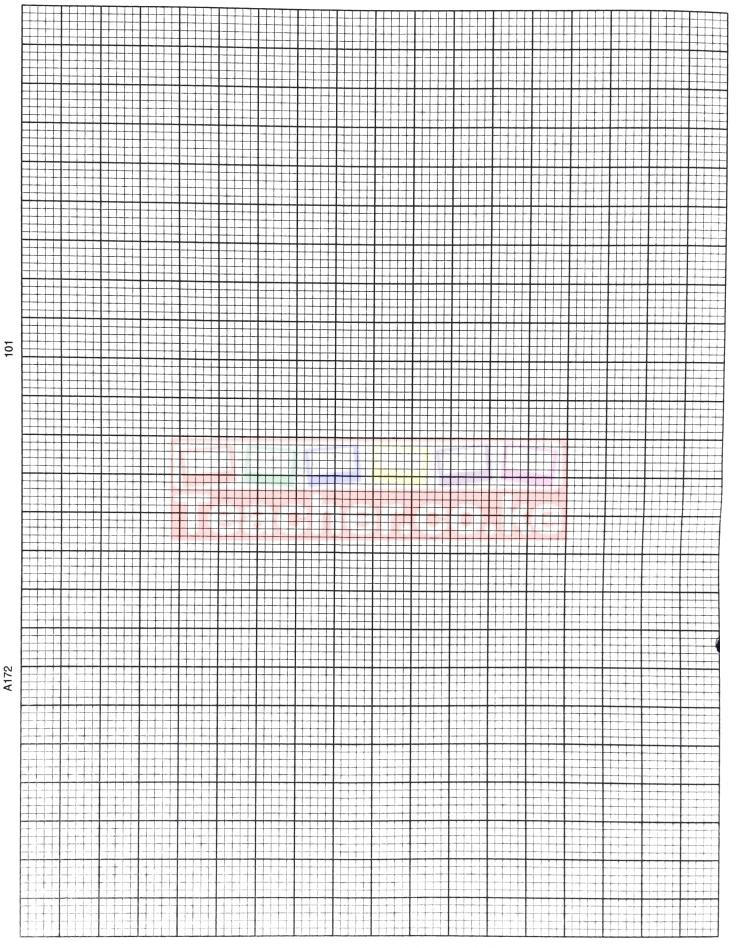


•••	
••	
••	
•	
,	
	Teacher co ke
2	











THIS IS THE LAST PRINTED PAGE.