THE KENYA NATIONAL EXAMINATIONS COUNCIL **Kenya Certificate of Secondary Education**

312/1

GEOGRAPHY

Paper 1

Rese



Mar. $2022 - 2\frac{3}{4}$ hours

Name	Index Number
Candidate's Signature	Date

Instructions to candidates

- E 2021 12055 2021 1205E 2021 (a) Write your name and index number in the spaces provided above.
- (b) Sign and write the date of examination in the spaces provided above.
- (c) This paper consists of two sections; A and B.
- (d) Answer all the questions in section A.
- (e) Answer question 6 and any other two questions from section B.
- (f) Answers **must** be written in the spaces provided at the end of question 10.
- (q) This paper consists of 20 printed pages.
- (h) Candidates should check the question paper to ascertain that all the pages are printed as indicated and that no questions are missing.
- (i) Candidates should answer the questions in English.

For Examiner's Use Only

Section	Questions	Maximum Score	Candidate's Score
A	1–5	25	
Series and a series of the ser	6	25	
В		25	
		25	
		Total Score	



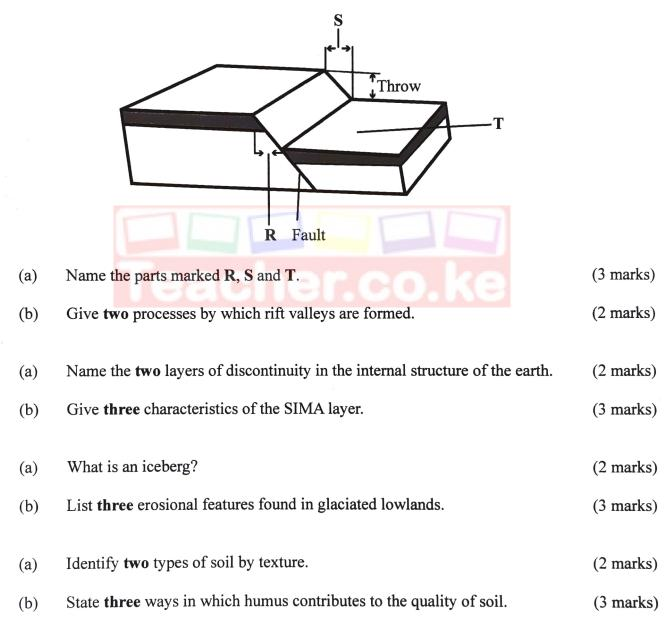
B036

SECTION A

Answer all the questions in this section.

1.	(a)	Apart from dew, name three other forms of precipitation.	(3 marks)
	(b)	State two conditions necessary for the formation of dew.	(2 marks)

2. The diagram below represents crustal rocks that have undergone the process of faulting. Use it to answer question 2 (a).



047

3.

4.

5.

B036



SECTION B

Answer question 6 and any other two questions from this section.

- 6. Study the map of Nyeri 1:50,000 (sheet 120/4) provided and answer the following questions.
 - (a) (i) Identify the two types of scales used in the map. (2 marks)
 - (ii) Give the six figure grid reference of the trigonometrical station 120TT27 in the North Western part of the area covered by the map. (2 marks)
 - (b) Measure the length of the all weather road loose surface (E583) from Easting 57 to Easting 66. Give your answer in kilometres. (2 marks)
 - (c) Draw a rectangle 12 cm by 16 cm to represent the area enclosed by Eastings 64 and 67, and Northings 51 and 55. (1 mark)

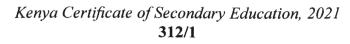
On the rectangle, mark and name each of the following:

- (i)Nyeri hill forest(1 mark)(ii)River Chanya(1 mark)(iii)Trigonometrical station 120T 19(1 mark)(iv)Kagundu School.(1 mark)
- (d) Describe the distribution of natural vegetation in the area covered by the map. (8 marks)
- (e) Citing evidence from the map, identify three economic activities carried out in the area covered by the map. (6 marks)



Teacher.co.ke

(a)	(i)	Give three components of the solar system.	(3 marks)
	(ii)	State three weaknesses of the Passing Star theory.	(3 marks)
(b)	(i)	What is the local time at Kinshasa 15°E when the local time at Maline 12.00 noon?	di 40°E, is (3 marks)
	(ii)	Give two reasons why the earth has a spherical shape.	(2 marks)
	(iii)	State three effects of revolution of the Earth around the Sun.	(3 marks)
(c)	(i)	Apart from the core, list the other four main layers of the earth's struct	ture. (4 marks)
	(ii)	State three characteristics of the inner core of the earth.	(3 marks)
	(iii)	Explain why the interior of the earth is hot.	(4 marks)
(a)	(i)	Name two saline lakes that are found in Kenya.	(2 marks)
	(ii)	Give four reasons why some lakes in the rift valley are saline.	(4 marks)
(b)	(i)	Apart from cirque lake, list two other lakes that are formed through gla process.	ciation (2 marks)
	(ii)	Describe the formation of a cirque lake.	(5 marks)
(c)	Expla	ain four positive effects of lakes to human activities.	(8 marks)
(d)	Your class is planning to carry out a field study on economic uses of a nearby lake.		lake.
	(i)	Give two reasons why they would require a route map.	(2 marks)
	(ii)	List two methods of data collection they are likely to use.	(2 marks)



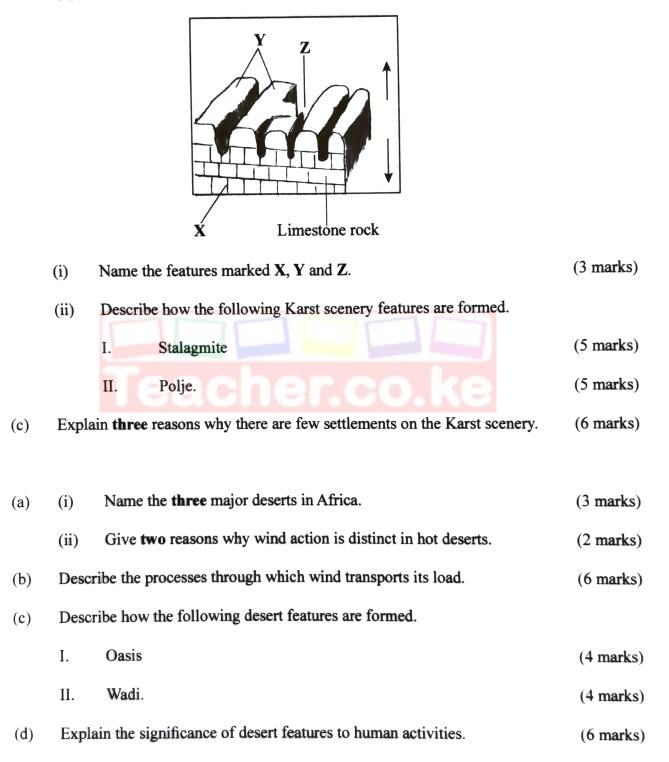
8.

7.

9. (a) (i) What is Karst scenery?

(2 marks)

- (ii) Give four conditions necessary for the development of Karst scenery. (4 marks)
- (b) The diagram below shows surface features in a limestone area. Use it to answer question 9(b)(i).



Download this and other FREE materials from https://teacher.co.ke/notes

10.


Teacher.co.ke

6

Teacharaa ka
Kenya Certificate of Secondary Education, 2021

Teacher.co.ke

Kome Contifects of Secondary Education 2021



THIS IS THE LAST PRINTED PAGE.

Download this and other FREE materials from https://teacher.co.ke/notes

B036

and the second se